

AIRPORT DIAGRAM

[USAF]

EDWARDS, CALIFORNIA

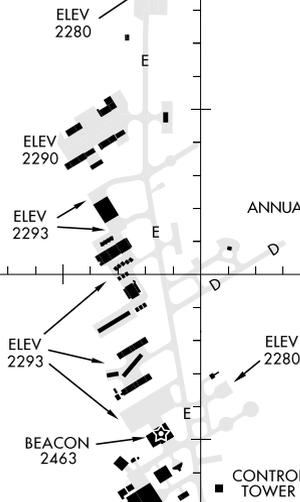
ATIS ★
 127.425 269.9
 JOSHUA APP CON
 133.65 348.7
 TOWER ★
 120.7 (CTAF) 318.1 (CTAF)
 GND CON
 121.8 225.4

34°57'N

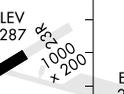
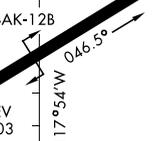
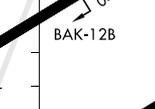
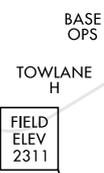


APRIL 2023
 ANNUAL RATE OF CHANGE
 0.1° W

34°56'N



34°55'N



34°54'N

RWY 5L-23R
 PCN 41 F/A/W/T
 RWY 5R-23L
 PCN 84 R/B/W/T

117°53'W

117°52'W

AIRPORT DIAGRAM

EDWARDS, CALIFORNIA
EDWARDS AFB (KEDW)

SW-3, 15 MAY 2025 to 12 JUN 2025

SW-3, 15 MAY 2025 to 12 JUN 2025