

APP CRS 076°
Rwy Idg 4017
TDZE 1901
Apt Elev 1907

RNAV (GPS) RWY 8

BLAIRSVILLE (DZJ)

RNP APCH - GPS

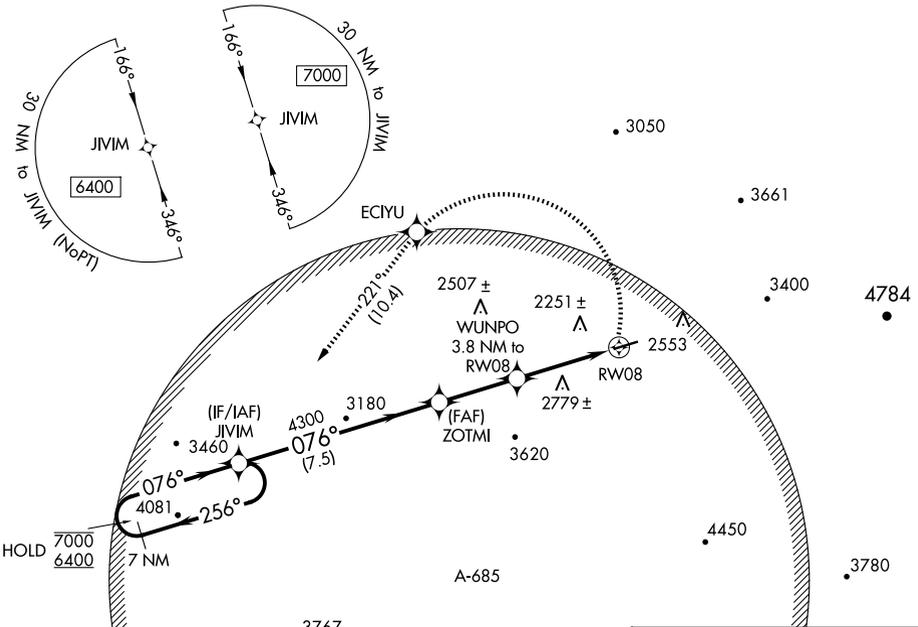
Procedure NA at night. Rwy 8 helicopter visibility reduction below 1 SM NA. When local altimeter setting not received, procedure NA. Circling NA for Cat D.

MISSED APPROACH: (Do not exceed 210K until JIVIM) Climbing left turn to 6400 direct ECIYU and on track 221° to JIVIM and hold, continue climb-in-hold to 6400.

AWOS-3PT
119.325

ATLANTA CENTER
134.8 379.95

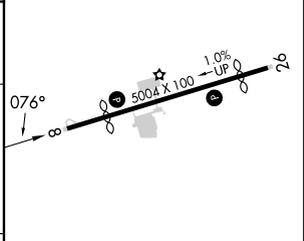
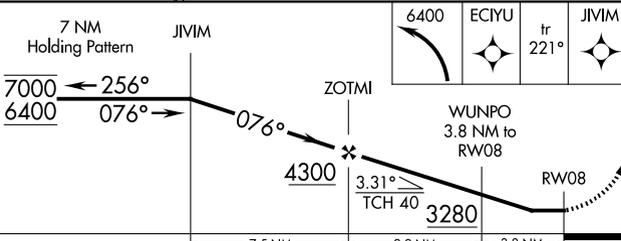
UNICOM
122.8 (CTAF) **Q**



SE-4, 15 MAY 2025 to 12 JUN 2025

SE-4, 15 MAY 2025 to 12 JUN 2025

ELEV 1907 **D** TDZE 1901



| CATEGORY | A | B | C | D |
|-------------------|--------------------------|---------------------------|-------------------------|--------------|
| LNVA MDA | 2860-1¼ 959 (1000-1¼) | 2860-1½ 959 (1000-1½) | 2860-3 | 959 (1000-3) |
| C CIRCLING | 2860-1¼ 953 (1000-1¼) | 2940-1½ 1033 (1100-1½) | 3180-3 1273 (1300-3) | NA |

MIRL Rwy 8-26 **Q**